# **STRATFORD MINING COMPLEX**

Monthly Compliance Noise Monitoring February 2019

# **Prepared for:**

Stratford Coal Pty Ltd PO Box 168 Gloucester NSW 2422



## PREPARED BY

SLR Consulting Australia Pty Ltd
ABN 29 001 584 612
10 Kings Road
New Lambton NSW 2305 Australia
(PO Box 447 New Lambton NSW 2305 Australia)
T: +61 2 4037 3200
E: newcastleau@slrconsulting.com www.slrconsulting.com

## **BASIS OF REPORT**

This report has been prepared by SLR Consulting Australia Pty Ltd with all reasonable skill, care and diligence, and taking account of the timescale and resources allocated to it by agreement with Stratford Coal Pty Ltd (the Client). Information reported herein is based on the interpretation of data collected, which has been accepted in good faith as being accurate and valid.

SLR Ref No: 630.11771-R15-v1.0.docx

May 2019

This report is for the exclusive use of the Client. No warranties or guarantees are expressed or should be inferred by any third parties. This report may not be relied upon by other parties without written consent from SLR

SLR disclaims any responsibility to the Client and others in respect of any matters outside the agreed scope of the work.

## DOCUMENT CONTROL

Reference	Date	Prepared	Checked	Authorised
630.11771-R15-v1.0	7 May 2019	Jordan Murray	Martin Davenport	Martin Davenport



## **CONTENTS**

1

Table 7
Table 8

Table 9

2	SMC NOISE CRITERIA	6
2.1	Project Approval Schedule 3 Environmental Performance Conditions	6
2.2	EPL Noise Limits – SMC Operations	8
2.3	Noise Limits at the Nominated Attended Noise Monitoring Locations	8
2.4	Assessment of Low-frequency Emissions	8
3	OPERATIONAL NOISE MONITORING METHODOLOGY	9
3.1	General Requirements	g
3.2	Operator-attended Noise Monitoring Locations	9
4	RESULTS	12
4.1	Operator-attended Noise Monitoring - SMC Operational Activity	12
4.1.1	Operator-attended Noise Survey Results – 'Atkins'	13
4.1.2	Operator-attended Noise Survey Results - 'Clarke'	14
4.1.3	Operator-attended Noise Survey Results - 'Hall'	16
4.1.4	Operator-attended Noise Survey Results - 'Lowrey'	17
4.1.5	Operator-attended Noise Survey Results - 'Pryce-Jones'	18
4.1.6	Operator-attended Noise Survey Results – Van der Drift	19
5	PERFORMANCE ASSESSMENT	20
5.1	Operations	20
5.2	Sleep Disturbance	20
6	CONCLUSION	21
DOCU	MENT REFERENCES	
TABLES		
Table 1	Noise Limits for the Nominated Noise Monitoring Locations	
Table 2	SMC Operational Noise Monitoring Locations	
Table 3	Operator attended Noise Survey Results - 'Atkins'	
Table 4 Table 5	Operator-attended Noise Survey Results - 'Clarke'  Operator-attended Noise Survey Results - 'Hall'	
Table 6	Attended Noise Survey Results - 'Lowrey'	

INTRODUCTION......5



Attended Noise Survey Results – 'Pryce Jones'......18

Attended Noise Survey Results – 'Van der Drift'......19

$\sim$	N IT	TE	N IT	TC
CO	IV	ΙÞ	IN	15

Table 10 Performance Assessment – Sleep Disturbance	2	:0
---	---	----

### **FIGURES**

Figure 1	Stratford Mining	Complex Attended	Noise Monitoring	g Locations 1

## **APPENDICES**

Appendix A Acsoutic Terminology
Appendix B Operator-attended Noise Survey Charts



## 1 Introduction

Stratford Coal Pty Limited (DCPL), a wholly owned subsidiary of Yancoal Australia Limited (Yancoal), has commissioned SLR Consulting Australia Pty Ltd (SLR) to conduct monthly noise monitoring for the Stratford Mining Complex (SMC) operations guided by the requirements of the Stratford Mining Complex (Stratford Extension Project) Noise Management Plan (NMP), Document No. NMP-R01-A, dated 19 October 2018. This report presents the results and findings from the operator-attended noise surveys conducted between Wednesday 27 February 2019 and Thursday 28 February 2019.

It is understood that the SMC collectively comprises the Stratford Coal Mine (SCM), the Bowens Road North Open Cut (BRNOC) and the associated coal processing and handling facilities. Run-of-mine (ROM) coal from the Duralie Coal Mine (DCM) is transported by rail to the SMC, where it is processed along with ROM coal from the SCM and BRNOC. SMC coal is then loaded and railed on the North Coast Railway to the port of Newcastle.

The objectives of the noise monitoring programme for this operating period were as follows:

- Conduct three rounds of external operator-attended noise measurements at the six nominated locations, representative of receivers in the area surrounding the SMC. The six nominated external operator-attended noise measurement locations are:
  - · Atkins Off Wenhams Cox Road, Stratford
  - Clarke Off Wenhams Cox Road, Stratford
  - Hall Upper Avon Road
  - Lowrey Off Crowthers Road, Stratford
  - Pryce Jones The Bucketts Way, Craven
  - Van der Drift Wood Street. Stratford

Noise monitoring will occur for a day, evening and night period. The day, evening and night periods being those defined in the NSW *Industrial Noise Policy* (EPA 2000).

- The operator will quantify and characterise the maximum (Lamax) and the intrusive (Laeq and Lceq) noise level contributions from SMC operations over a 15 minute measurement period. In addition, the operator will quantify and characterise the overall levels of ambient noise (i.e. Lamax, La1, La10, La90, and Laeq) over the 15 minute measurement interval.
- Assess the noise emissions of SMC and determine compliance with respect to the limits contained in the NMP.

In addition to monthly noise monitoring at the nominated residential receivers, the NMP requires quarterly noise monitoring of rail activity and verification monitoring of the Real Time Noise Monitor (RTNM) network however these were not conducted during the February monitoring.

The following report uses specialist acoustic terminology. An explanation of common terms is provided in **Appendix A**.



## 2 SMC Noise Criteria

The figures presented in this Section are extracts from the *Stratford Extension Project* (SSD-4966) Development Consent dated 29 May 2015.

## 2.1 Project Approval Schedule 3 Environmental Performance Conditions

#### **ACQUISITION UPON REQUEST**

 Upon receiving a written request for acquisition from an owner of the land listed in Table 1, the Applicant shall acquire the land in accordance with the procedures in conditions 5-6 of Schedule 4.

Table 1: Land subject to acquisition upon request

Property ID					
40/51/Cr1 – L. Blanch	42 – D. Blanch				
Cr7 – Pryce-Jones	Cr 2 – Boorer				

Note: To interpret the location referred to in Table 1 see the applicable figure in Appendix 5.

However, the obligation to acquire a property does not apply if the Applicant has a negotiated agreement with the owner/s of the relevant land that sets aside acquisition under the terms of this consent, and the Applicant has advised the Department in writing of the terms of this agreement.

#### ADDITIONAL MITIGATION UPON REQUEST

2. Upon receiving a written request from the owner of any residence on the land listed in Tables 1 and 2, the Applicant shall implement additional noise mitigation measures (such as double glazing, insulation, and/or air conditioning) at the residence in consultation with the owner. These measures must be reasonable and feasible and directed towards reducing the noise impacts of the development on the residence.

If within 3 months of receiving this request from the owner, the Applicant and the owner cannot agree on the measures to be implemented, or there is a dispute about the implementation of these measures, then either party may refer the matter to the Secretary for resolution.

Table 2: Land subject to additional noise mitigation upon request

Property ID	Property ID		
31(1) – Isaac	60 - Healy / Greenwood		
44 - Cross / Jane	36 – Wallace		
37 – Worth	29 – Ward		
15(3) – Falla			

Note: To interpret the locations referred to in Table 2 see the applicable figure in Appendix 5.

However, the obligation to implement noise mitigation measures does not apply if the Applicant has a negotiated agreement with the owner/s of the relevant residence or land that sets aside noise mitigation measures under the terms of this consent, and the Applicant has advised the Department in writing of the terms of this agreement.



### NOISE

#### **Hours of Operation**

The Applicant shall comply with the operating hours in Table 3.

Table 3: Operating hours

Activity	Operating Hours
Open cut mining operations in the Bowens Road North and Roseville West Extension pits     Recovery and transport of CHPP rejects for re-processing     Construction of the noise mitigation bunds on the western side of the Avon North, Roseville West Extension and Stratford East pits	7 am to 6 pm, 7 days per week
<ul> <li>Open cut mining operations in the Avon North and Stratford East pits</li> <li>Coal processing, loading and dispatch of product coal trains</li> </ul>	24 hours a day, 7 days per
Maintenance activities	week

#### Noise Criteria

The Applicant shall ensure that the noise generated by the development does not exceed the criteria in 4. Table 4 at any residence on privately-owned land.

Table 4: Noise criteria dB(A)

Land	Land Day L <sub>Aeq(15 min)</sub>		Night L <sub>Aeq(15 min)</sub>	Night L <sub>A1 (1 min)</sub>	
40/51/Cr1 -	43	L <sub>Aeq(15 min)</sub> 43	43	50	
L. Blanch					
Cr7 – Pryce-Jones	43	43	43	49	
42 – D. Blanch	42	42	42	50	
Cr 2 – Boorer	41	41	41	49	
31(1) - Isaac	40	40	40	48	
36 – Wallace	39	39	39	47	
44 – Cross / Jane					
60 – Healy / Greenwood	39	39	39	45	
37 – Worth	38	38	38	46	
29 – Ward	38	38 37		45	
23 – Bagnall	37	37	37	45	
31(2) – Isaac					
296 – Watson					
297 – Bosma					
298 – Yates	36	36	36	45	
15(3) – Falla	39	35	35	45	
15(2) – Falla	36	35	35	45	
Stratford Village	37	36	35	45	
All other privately- owned residences	35	35 35		45	

To interpret the locations referred to in Table 4 see the applicable figure(s) in Appendix 5. Stratford village is shown on the figure(s) in Appendix 5.



Page 7

## 2.2 EPL Noise Limits – SMC Operations

The noise limits specified in EPL 5161 are consistent with the noise criteria specified in SSD-4966.

## 2.3 Noise Limits at the Nominated Attended Noise Monitoring Locations

The site specific noise limits for the six nominated attended noise monitoring locations are summarised in **Table 1**.

**Table 1** Noise Limits for the Nominated Noise Monitoring Locations

Locality	Intrusiveness Criteria LAeq(15minute)			Night LA1(1minute) Criterion
	Day	Evening	Night	Night
Atkins <sup>1</sup>	35	35	35	45
Clarke <sup>1,2</sup>	37	37	37	45
Hall	35	35	35	45
Lowrey	35	35	35	45
Pryce Jones <sup>3</sup>	43	43	43	49
Van der Drift	37	36	35	45

Note 1: Owned by Stratford Coal Pty Ltd

Note 2: Criteria adopted from Bagnall as a guide only and are not definitive at this location.

Note 3: Land subject to acquisition upon request.

## 2.4 Assessment of Low-frequency Emissions

To address the low-frequency noise assessment issues raised in the 2014 Independent Environmental Audit, as outlined in the VIPAC letter (29N-15-0009-TNT-472681-0, dated 26 February 2015), the following analysis of the operator-attended monitoring data was proposed:

...a full  $L_{Ceq}$  minus  $L_{Aeq}$  spectrum low frequency analysis will be conducted on all noise compliance measurements where the mine noise contribution is deemed to be the dominant noise source. This will be conducted in accordance with the guidance set out in the INP in accordance with the requirements of Development Consent 23-98/99 Schedule 3 Condition 7(a) and Development Consent 39-02-01 Schedule 2 Condition 6.4C(a)(i).

The low-frequency analysis proposed above shall also serve to meet the *Compliance Monitoring* requirement of Section 5(d) of Appendix 6 *Noise Compliance Assessment* of the Stratford Extension Project Development Consent (SSD-4966, dated 29 May 2015), that states:

...the use of an appropriate modifying factor for low frequency noise to be applied during compliance testing at any individual residence if low frequency noise is present (in accordance with the INP) and before comparison with the specified noise levels in the consent.

Low frequency noise is assessed under the *NSW Noise Policy for Industry* (NPfI) methodology following its introduction in 2017, and replaces the INP methodology. A full Lceq minus LAeq and, where applicable, low frequency 1/3 octave analysis of SMC noise contributions was conducted at the following locations:

Atkins - Evening



- Bagnall Day, evening and night
- Van der Drift Evening

At all other locations SMC was not audible and/or significantly below the relevant noise criteria and is therefore not addressed further. The results of the operator attended noise measurements presented in **Section 4**.

# 3 Operational Noise Monitoring Methodology

## 3.1 General Requirements

All acoustic instrumentation employed throughout the monitoring programme has been designed to comply with the requirements of AS IEC 61672.1 – 2004 *Electroacoustics—Sound level meters — Specifications*, AS IEC 61672.2-2004, AS IEC 61672.3-2004 and carried current NATA or manufacturer calibration certificates. Instrument calibration was checked before and after each measurement survey, with the variation in calibrated levels not exceeding ±0.5 dBA.

All operator-attended noise measurements were conducted using a one-third octave integrating Brüel & Kjær Type 2270 (s/n 2679354) together with a Svantek SV30A acoustical calibrator (s/n 24713).

## 3.2 Operator-attended Noise Monitoring Locations

Noise monitoring was conducted in accordance with the requirements of the NMP.

Operator-attended noise measurements were conducted during the day, evening and night-time period for a minimum of 15 minutes per period at each of the six nominated residential noise monitoring locations. The details of the operator-attended SMC operational noise monitoring locations are contained within **Table 2** and shown generally in **Figure 1**. During the operator-attended noise measurements, the character and relative contribution of ambient noise sources and SMC contributions were determined by observations on site.

**Table 2** SMC Operational Noise Monitoring Locations

Monitoring Location	Receiver Type	Resident / Owner	Monitoring Location - MGA Zone 56	
			Easting (m)	Northing (m)
Atkins	Residence	Atkins	401544	6447134
Clarke	Residence	Clarke	404406	6445783
Hall	Residence	Hall	398269	6443709
Lowrey	Residence	Lowrey	399193	6445879
Pryce Jones	Residence	Pryce Jones	400807	6441846
Van der Drift	Residence	Van der Drift	400171	6445775

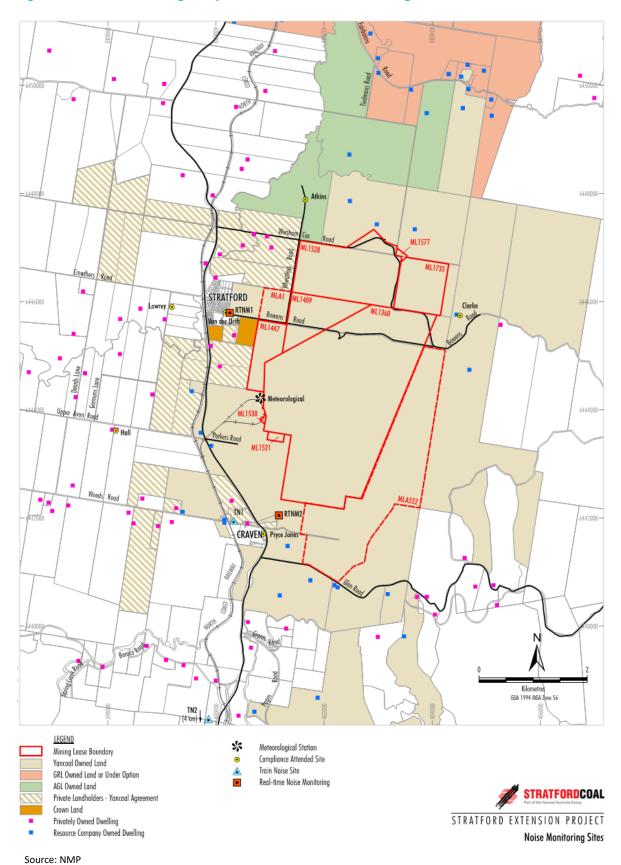


Stratford Coal Pty Ltd Stratford Mining Complex Monthly Compliance Noise Monitoring February 2019

The objective of the SMC operational operator-attended noise monitoring was to measure the maximum (LAmax) and the LAeq(15minute) noise level contributions at the nearest potentially affected receptors to determine the noise contribution of mining activities associated with SMC operations over a 15 minute measurement period. During the measurement, the operator also quantifies and characterises the overall levels of ambient noise in the area (i.e. LAmax, LA1, LA10, LA90, and LAeq) over the 15 minute measurement interval.



Figure 1 Stratford Mining Complex Attended Noise Monitoring Locations



#### SLR Ref No: 630.11771-R15-v1.0.docx May 2019

## 4 Results

## 4.1 Operator-attended Noise Monitoring - SMC Operational Activity

Operator-attended noise measurements were conducted during a day, evening and night period between Wednesday 27 February 2019 and Thursday 28 February 2019. Results of the operator-attended noise surveys at residential locations are provided in **Sections 4.1.1** to **4.1.6** 

A summary of the results for the attended noise monitoring are displayed graphically in **Appendix B** showing Lamax, Laeq, and Laeq(<1.25kHz) in **1**-second intervals throughout the monitoring survey.

Ambient noise levels presented include all noise sources such as transport (roads, rail and aircraft), fauna (insects, frogs, birds, and bats), farm animals (cows, bulls), the natural environment (wind, wind in trees), domestic noises, other industrial operations as well as SMC noise emissions.

Weather data during the monitoring period has been obtained from the weather station located on the SMC site.

The tables provide the following information:

- Date and start time, operator and equipment details.
- Monitoring location.
- Wind velocity (m/s) and temperature (°C) at the measurement location.
- Typical maximum (LAmax) and contributed LAeq(15minute) noise levels.



## 4.1.1 Operator-attended Noise Survey Results – 'Atkins'

Results of the operator-attended noise surveys at 'Atkins' are provided in **Table 3**. Monitoring location 'Atkins' represents residential receptors located to the north of the site.

Table 3 Operator-attended Noise Survey Results - 'Atkins'

Period	Date/Start Time/	Primar	Primary Noise Descriptor dBA (15 minute)					Description of Noise Emissions and Typical
	Weather	LAmax	LA1	LA10	LA90	LAeq	LAeq (≤1.25kHz)	Maximum Noise Levels (dBA)
Day	28/2/19 10:57 25°C 2 m/s N	55	39	33	25	30	27	Site related noise events:  SMC: Audible  Engine noise 22-28  LAeq(15minute) contribution  27 dBA  Other noise events:  Birdsong 42-55  Livestock 34-41
Evening	27/2/19 20:10 21°C 2 m/s E	52	47	46	39	43	31	Site related noise events:  SMC: Audible  Engine noise 28-29  Haul trucks 29-36  LAeq(15minute) contribution 31 dBA  Other noise events: Insects 39-47  Livestock 52
Night	27/2/19 22:28 18°C 1 m/s WSW 0 CC	44	42	39	34	37	28	Site related noise events:  SMC: Audible  Dozer and haul trucks 24-36  LAeq(15minute) contribution 28 dBA  LAmax contribution 36 dBA  Other noise events: Insects 37-44

SMC operations were audible during the day, evening and night-time surveys. SMC operations generated an LAeq(15minute) noise contribution of 27 dBA, 31 dBA and 28 dBA during the day, evening and night-time, respectively. During the night time period general engine noise generated LAmax noise levels of up to 36 dBA at the monitoring location.

It was noted during the evening measurement that the Lceq was less than 15 dB above the LAeq and therefore no further low frequency assessment was required.



## 4.1.2 Operator-attended Noise Survey Results - 'Clarke'

Results of the operator-attended noise surveys at 'Clarke' are provided in **Table 4**. Monitoring location 'Clarke' represents residential receptors located to the east of the site, and is a SMC owned property. The monitoring results at Clarke are used to determine SMC contributions at the 'Bagnall' residence located further to the east.

Table 4 Operator-attended Noise Survey Results - 'Clarke'

Clarke	Date/Start Time/	Primar	y Noise	Descript	Description of Noise Emissions and Typical			
	Weather	LAmax	LA1	LA10	LA90	LAeq	LAeq (≤1.25kHz)	Maximum Noise Levels (dBA)
Day	28/2/19 11:22 25°C 2 m/s N	53	47	44	37	41	40	Site related noise events:  SMC: Audible  Dozer 36-41  Haul trucks 35-43  LAeq(15minute) contribution 40 dBA  Other noise events: Insects 37-39  Birdsong 41-53
Evening	27/2/19 21:45 20°C Calm	61	48	45	40	43	41	Site related noise events:  SMC: Audible Pit operations 38-40 Haul trucks 38-50  LAeq(15minute) contribution 42 dBA Other noise events: Insects 34-37 Livestock 61
Night	27/2/19 22:02 20°C 1 m/s NW 0 CC	53	50	48	42	45	44	Site related noise events:  SMC: Audible Pit operations 38-40 Haul trucks 38-51  LAeq(15minute) contribution 44 dBA  LAmax contribution 51 dBA  Other noise events: Insects 34-37 Operator 53



Mining operations in the Avon North open cut were the dominant noise source during the day, evening and night-time periods. SMC operations generated an LAeq(15minute) noise contribution of 40 dBA, 42 dBA and 44 dBA during the day, evening and night-time, respectively. During the night time period the operation of haul trucks generated LAmax noise levels of up to 51 dBA at the monitoring location.

Taking into account the distance between the observed SMC operations and the nearest privately owned residence Bagnall, Laeq(15minute) noise levels of 33 dBA during the daytime, 35 dBA during the evening and 37 dBA during the night-time are predicted at the Bagnall location. Lamax noise levels are predicted to be 44 dBA. This figure is considered conservative as it takes into account corrections for propagation distance only (i.e. no shielding due to topography or atmospheric absorption). As such SMC operations are considered to be compliant at the Bagnall location.

It was noted during all measurement periods that the LCeq was less than 15 dB above the LAeq and therefore no further low frequency assessment was required.



## 4.1.3 Operator-attended Noise Survey Results - 'Hall'

Results of the operator-attended noise surveys at 'Hall' are provided in **Table 5.** Monitoring location 'Hall' represents residential receptors located to the southwest of the site.

Table 5 Operator-attended Noise Survey Results - 'Hall'

Period Date/Start		Primar	y Noise I	Descripto	Description of Noise Emissions and Typical			
Weather		LAmax	LA1	LA10	LA90	LAeq	LAeq (≤1.25kHz)	Maximum Noise Levels (dBA)
Day	28/2/19 12:42 27°C 3.5 m/s NE	63	56	48	30	44	42	Site related noise events:  SMC: Barely Audible  Engine noise <25  LAeq(15minute) contribution <25 dBA  Other noise events:  Road traffic 28-33  Livestock 32  Birdsong 36-63
Evening	27/2/19 18:58 24°C 2.5 m/s E	64	52	45	39	43	38	Site related noise events:  SMC: Audible Intermittent haul trucks 24-39 Engine noise 25-27 LAeq(15minute) contribution 27 dBA Other noise events: Road traffic 25-34 Birdsong 64 Aeroplane 51 Insects 37-44 Train 45
Night	27/2/19 23:42 17°C Calm 0 CC	46	45	43	38	41	25	Site related noise events: SMC: Audible Engine noise, haul trucks. 20-32 LAeq(15minute) contribution 25 dBA LAmax contribution 32 dBA Other noise events: Insects 38-46 Road traffic 32

SMC operations were barely audible during the day and audible during the evening and night-time operator attended noise surveys at this location. SMC operations generated an LAeq(15minute) noise contribution of <25 dBA during the day, 27 dBA during the evening and 25 dBA during the night-time. During the night time period SMC operations generated LAmax noise levels of 32 dBA at the monitoring location.



## 4.1.4 Operator-attended Noise Survey Results - 'Lowrey'

Results of the operator-attended noise surveys at 'Lowrey' are provided in **Table 6**. Monitoring location 'Lowrey' represents residential receptors located to the west of the site and west of Bucketts Way.

Table 6 Attended Noise Survey Results - 'Lowrey'

Lowrey	Date/Start Time/	Primar	y Noise I	Descripto	Description of Noise Emissions and Typical			
	Weather	LAmax	LA1	LA10	LA90	LAeq	LAeq (≤1.25kHz)	Maximum Noise Levels (dBA)
Day	28/2/19 10:13 25°C 1.5 m/s ENE	56	52	46	37	43	40	Site related noise events:  SMC: Audible at times  Engine noise <30  LAeq(15minute) contribution <30 dBA  Other noise events:  Quad bike farm implement 32-54  Road traffic 47  Birdsong 43  Aeroplane 53
Evening	27/2/19 19:43 22°C 2 m/s ENE	66	63	52	35	50	50	Site related noise events:  SMC: Audible  Haul trucks/engine noise 27-33  LAeq(15minute) contribution 29 dBA  Other noise events:  Road traffic 35-46 Insects 32-35 Birdsong 44 Train 66 Livestock 52
Night	28/2/19 00:09 17°C Calm 0 CC	50	44	41	36	39	33	Site related noise events:  SMC: Audible  Haul trucks / engine noise 24-34  Dumping 34-37  LAeq(15minute) contribution 28 dBA  LAmax contribution 37 dBA  Other noise events:  Road traffic 48  Insects 38-44  Livestock 38-50

SMC operations were audible at times during the day and audible during the evening and night-time monitoring periods at this location. The SMC LAeq(15minute) noise contribution was estimated at <30 dBA during the day, 29 dBA during the evening and 29 dBA during the night-time with an LAmax up to 37 dBA.



## 4.1.5 Operator-attended Noise Survey Results - 'Pryce-Jones'

Results of the operator-attended noise surveys at 'Pryce Jones' are provided in **Table 7.** Monitoring location 'Pryce Jones' represents residential receptors located in Craven to the south of the site.

Table 7 Attended Noise Survey Results – 'Pryce Jones'

Pryce- Jones	Date/Start Time/	Primar	y Noise	Descripto	Description of Noise Emissions and Typical			
Jones	Weather	LAmax	LA1	LA10	LA90	LAeq	LAeq (≤1.25kHz)	Maximum Noise Levels (dBA)
Day	28/2/19 13:04 27°C 2.5 m/s NE	76	71	60	35	58	57	Site related noise events:  SMC: Inaudible  Other noise events:  Traffic 69-76 Insects 35-39 Birdsong 48-55
Evening	27/2/19 18:37 24°C 4 m/s E	70	66	55	37	53	52	Site related noise events:  SMC: Audible Intermittent haul trucks 28-35  LAeq(15minute) contribution 30 dBA  Other noise events: Birdsong 47 Road traffic 59-70 Wind in trees 34-39
Night	27/2/18 23:19 18°C Calm 0 CC	66	55	42	35	44	42	Site related noise events:  SMC: Audible  Dozer 25 Intermittent haul trucks 23-30  LAeq(15minute) contribution 25 dBA  LAmax contribution 30 dBA  Other noise events: Road traffic 66 Insects35-44 Bats 46 Livestock 36-42

SMC operations were inaudible during the day and audible the evening and night-time period surveys at this location. The evening and night surveys generated an LAeq(15minute) contribution 30 dBA and 25 dBA respectively with engine noise generating an LAmax of 30 dBA during the night-time period.



## 4.1.6 Operator-attended Noise Survey Results – Van der Drift

Results of the operator-attended noise surveys at 'Van der Drift' are provided in Table 8.

Table 8 Attended Noise Survey Results – 'Van der Drift'

Van der Drift	Date/Start Time/	Primar	y Noise	Descripto	Description of Noise Emissions and Typical			
Dine	Weather	LAmax	LA1	LA10	LA90	LAeq	LAeq (≤1.25kHz)	Maximum Noise Levels (dBA)
Day	28/2/19 11:51 25°C 2 m/s NNE	66	56	49	37	46	36	Site related noise events:  SMC: Audible  Haul trucks and engine noise 24-30  LAeq(15minute) contribution 28 dBA  Other noise events: Construction 45-58 Birdsong 43-66 Road traffic 34-44
Evening	27/2/19 19:22 23°C 2 m/s ENE	60	43	39	31	36	33	Site related noise events:  SMC: Audible  Haul trucks/engine noise 27-40  LAeq(15minute) contribution  33 dBA  Other noise events:  Road traffic 36  Dogs barking 45  Insects 25-30  Birdsong 55-60
Night	27/2/19 22:54 18°C Calm 0 CC	58	50	43	33	40	30	Site related noise events:  SMC: Audible  Haul trucks/engine noise 24-36  LAeq(15minute) contribution 30 dBA  LAmax contribution 36 dBA  Other noise events:  Bats 50-58  Insects 32-35

SMC operations were audible during the day, evening and the night-time operator attended noise surveys at this location generating an Laeq(15minute) noise contribution of 28 dBA, 33 dBA and 30 dBA respectively. Lamax noise levels of 36 dBA were measured during the night-time survey.

It was noted during the evening measurement that the Lceq was less than 15 dB above the LAeq and therefore no further low frequency assessment was required.



## 5 Performance Assessment

## 5.1 Operations

Results of the operator-attended noise measurements compared with the relevant noise criteria contained in the SMC Development Consent are given in **Table 9**.

**Table 9** Performance Assessment – Operations

	Estimated SMC LAeq(15minute) Noise Level dBA <sup>1</sup>			Noise Criteria LAeq(15minute) dBA			Compliance		
	Day	Eve	Night	Day	Eve	Night	Day	Eve	Night
Atkins	27	31	28	35	35	35	Yes	Yes	Yes
Clarke <sup>2</sup>	40	42	44	37	37	37	N/A <sup>4</sup>	N/A <sup>4</sup>	N/A <sup>4</sup>
Bagnall <sup>3</sup>	33	35	37	37	37	37	Yes	Yes	Yes
Hall	<25	27	25	35	35	35	Yes	Yes	Yes
Lowrey	<30	29	28	35	35	35	Yes	Yes	Yes
Pryce Jones	I/A <sup>1</sup>	30	25	43	43	43	Yes	Yes	Yes
Van der Drift	28	33	30	37	36	35	Yes	Yes	Yes

Note 1: I/A = Inaudible.

Note 2: Owned by Stratford Coal Pty Ltd. Criteria adopted from Bagnall.

Note 3: Calculated result from monitoring location Clarke.

Note 4: Criteria adopted as a guide only.

Results presented in **Table 9** indicate that SMC operations during the operator-attended noise monitoring at all privately owned locations were compliant with the relevant Development Consent conditions. Noise levels at Clarke were above the adopted noise criteria, however the Clarke property is owned by Stratford Coal Pty Ltd.

# 5.2 Sleep Disturbance

Results of the night period sleep disturbance measurements compared with the relevant noise criteria contained in the Development Consent are given in **Table 10**.

Table 10 Performance Assessment – Sleep Disturbance

Location	SMC LA1(1minute) Contribution	Noise Criteria LA1(1minute)	Compliance
Atkins	36	45	Yes
Clarke <sup>1</sup>	51	45	N/A <sup>3</sup>
Bagnall <sup>2</sup>	44	45	Yes
Hall	32	45	Yes
Lowrey	37	45	Yes
Pryce Jones	30	49	Yes



Location	SMC LA1(1minute) Contribution	Noise Criteria LA1(1minute)	Compliance
Van der Drift	36	45	Yes

Note 1: Owned by Stratford Coal Pty Ltd. Criteria adopted from Bagnall.

Note 2: Calculated result from monitoring location Clarke.

Note 3: Criteria adopted as a guide only.

**Table 10** indicate that SMC operations during the night-time operator-attended noise monitoring at all privately owned locations were compliant with the relevant Development Consent conditions. Noise levels at Clarke were above the adopted noise criteria, however the Clarke property is owned by Stratford Coal Pty Ltd.

## 6 Conclusion

SLR was engaged by Stratford Coal Pty Limited to conduct monthly noise monitoring for the Stratford Mining Complex (SMC) operations guided by the requirements of the *Stratford Mining Complex Noise Management Plan* (NMP), Document No. NMP-R01-A, dated October 2018.

Operator-attended noise monitoring was conducted at six residential receiver locations between Wednesday 27 February 2019 and Thursday 28 February 2019 in order to determine the noise performance of the SMC operations against the Development Consent conditions.

Based on the measured SMC noise contribution, compliance with the relevant operational noise criteria was achieved at all noise monitoring locations during the day, evening and night monitoring periods, with the exception of Clarke during the day period. Noise levels at Clarke were above the adopted noise criteria, however the Clarke property is owned by Stratford Coal Pty Ltd.

Based on the measured SMC noise contribution, compliance with the relevant sleep disturbance noise criteria was achieved at all noise monitoring locations during the night-time noise monitoring period, with the exception of Clarke. Noise levels at Clarke were above the adopted noise criteria, however the Clarke property is owned by Stratford Coal Pty Ltd.

.



# **APPENDIX A**

Acoustic Terminology



#### 1. Sound Level or Noise Level

The terms 'sound' and 'noise' are almost interchangeable, except that 'noise' often refers to unwanted sound.

Sound (or noise) consists of minute fluctuations in atmospheric pressure. The human ear responds to changes in sound pressure over a very wide range with the loudest sound pressure to which the human ear can respond being ten million times greater than the softest. The decibel (abbreviated as dB) scale reduces this ratio to a more manageable size by the use of logarithms.

The symbols SPL, L or LP are commonly used to represent Sound Pressure Level. The symbol LA represents A-weighted Sound Pressure Level. The standard reference unit for Sound Pressure Levels expressed in decibels is  $2 \times 10^{-5}$  Pa.

#### 2. 'A' Weighted Sound Pressure Level

The overall level of a sound is usually expressed in terms of dBA, which is measured using a sound level meter with an 'A-weighting' filter. This is an electronic filter having a frequency response corresponding approximately to that of human hearing.

People's hearing is most sensitive to sounds at mid frequencies (500 Hz to 4,000 Hz), and less sensitive at lower and higher frequencies. Different sources having the same dBA level generally sound about equally loud.

A change of 1 dB or 2 dB in the level of a sound is difficult for most people to detect, whilst a 3 dB to 5 dB change corresponds to a small but noticeable change in loudness. A 10 dB change corresponds to an approximate doubling or halving in loudness. The table below lists examples of typical noise levels.

Sound Pressure Level (dBA)	Typical Source	Subjective Evaluation
130	Threshold of pain	Intolerable
120	Heavy rock concert	Extremely
110	Grinding on steel	noisy
100	Loud car horn at 3 m	Very noisy
90	Construction site with pneumatic hammering	
80	Kerbside of busy street	Loud
70	Loud radio or television	
60	Department store	Moderate to
50	General Office	quiet
40	Inside private office	
30	Inside bedroom	very quiet
20 Recording studio		Almost silent

Other weightings (eg B, C and D) are less commonly used than A-weighting. Sound Levels measured without any weighting are referred to as 'linear', and the units are expressed as dB(lin) or dB.

#### 3. Sound Power Level

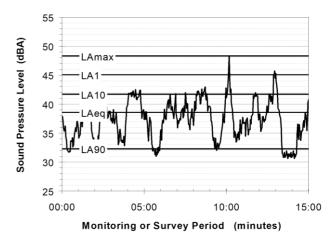
The Sound Power of a source is the rate at which it emits acoustic energy. As with Sound Pressure Levels, Sound Power Levels are expressed in decibel units (dB or dBA), but may be identified by the symbols SWL or LW, or by the reference unit  $10^{-12}$  W.

The relationship between Sound Power and Sound Pressure is similar to the effect of an electric radiator, which is characterised by a power rating but has an effect on the surrounding environment that can be measured in terms of a different parameter, temperature.

#### 4. Statistical Noise Levels

Sounds that vary in level over time, such as road traffic noise and most community noise, are commonly described in terms of the statistical exceedance levels LAN, where LAN is the Aweighted sound pressure level exceeded for N% of a given measurement period. For example, the LA1 is the noise level exceeded for 1% of the time, LA10 the noise exceeded for 10% of the time, and so on.

The following figure presents a hypothetical 15 minute noise survey, illustrating various common statistical indices of interest.



Of particular relevance, are:

LA1 The noise level exceeded for 1% of the 15 minute interval.

LA10 The noise level exceeded for 10% of the 15 minute interval.

This is commonly referred to as the average maximum noise level.

LA90 The noise level exceeded for 90% of the sample period. This noise level is described as the average minimum background sound level (in the absence of the source under consideration), or simply the background level.

LAeq The A-weighted equivalent noise level (basically, the average noise level). It is defined as the steady sound level that contains the same amount of acoustical energy as the corresponding time-varying sound.

### 5. Frequency Analysis

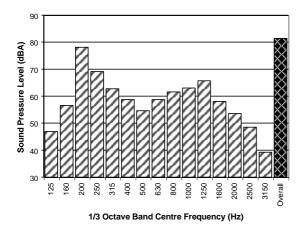
Frequency analysis is the process used to examine the tones (or frequency components) which make up the overall noise or vibration signal.

The units for frequency are Hertz (Hz), which represent the number of cycles per second.

Frequency analysis can be in:

- Octave bands (where the centre frequency and width of each band is double the previous band)
- 1/3 octave bands (three bands in each octave band)
- Narrow band (where the spectrum is divided into 400 or more bands of equal width)

The following figure shows a 1/3 octave band frequency analysis where the noise is dominated by the 200 Hz band. Note that the indicated level of each individual band is less than the overall level, which is the logarithmic sum of the bands.



#### 6. Annoying Noise (Special Audible Characteristics)

A louder noise will generally be more annoying to nearby receivers than a quieter one. However, noise is often also found to be more annoying and result in larger impacts where the following characteristics are apparent:

- Tonality tonal noise contains one or more prominent tones (ie differences in distinct frequency components between adjoining octave or 1/3 octave bands), and is normally regarded as more annoying than 'broad band' noise.
- Impulsiveness an impulsive noise is characterised by one or more short sharp peaks in the time domain, such as occurs during hammering.
- Intermittency intermittent noise varies in level with the change in level being clearly audible. An example would include mechanical plant cycling on and off.
- Low Frequency Noise low frequency noise contains significant energy in the lower frequency bands, which are typically taken to be in the 10 to 160 Hz region.



# **APPENDIX B**

**Operator Attended Noise Survey Charts** 



Figure B1 - Day Period - 'Atkins' Operator Attended Noise Survey Results

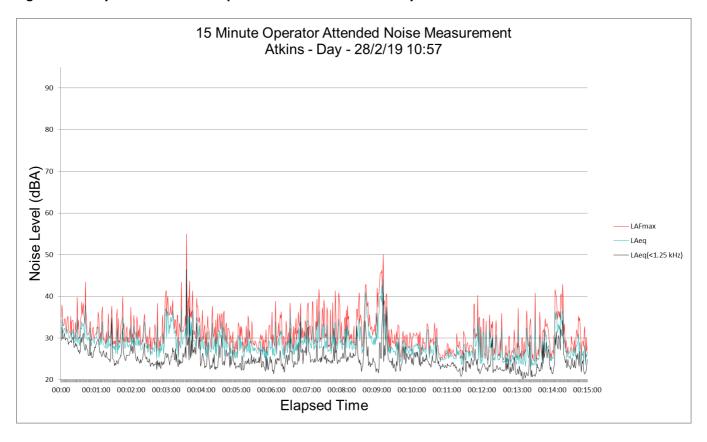


Figure B2 – Evening Period – 'Atkins' Operator Attended Noise Survey Results

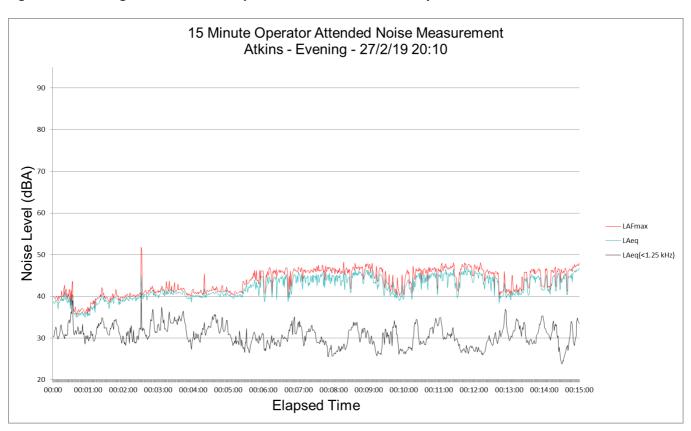


Figure B3 – Night Period – 'Atkins' Operator Attended Noise Survey Results

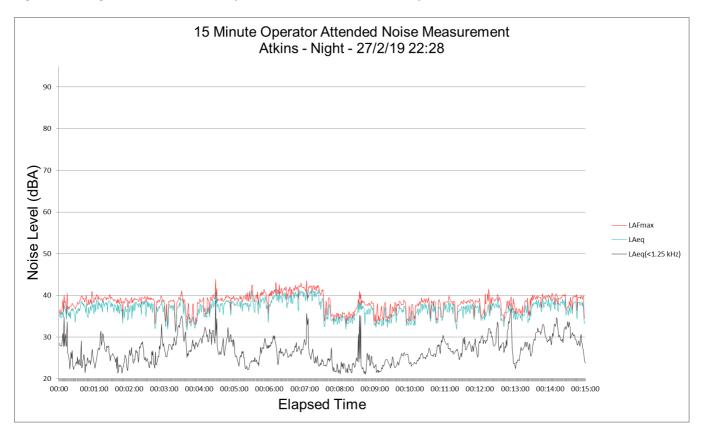


Figure B4 - Day Period - 'Clarke' Operator Attended Noise Survey Results

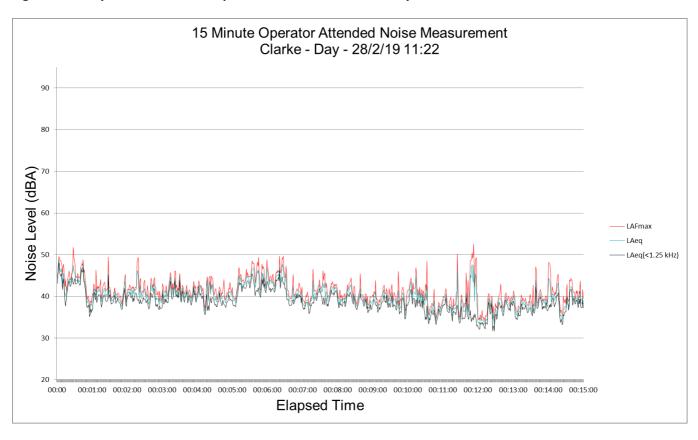


Figure B5 – Evening Period – 'Clarke' Operator Attended Noise Survey Results

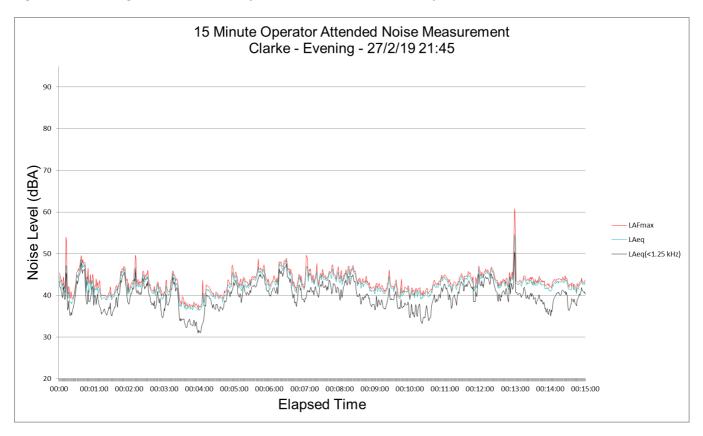


Figure B6 – Night Period – 'Clarke' Operator Attended Noise Survey Results

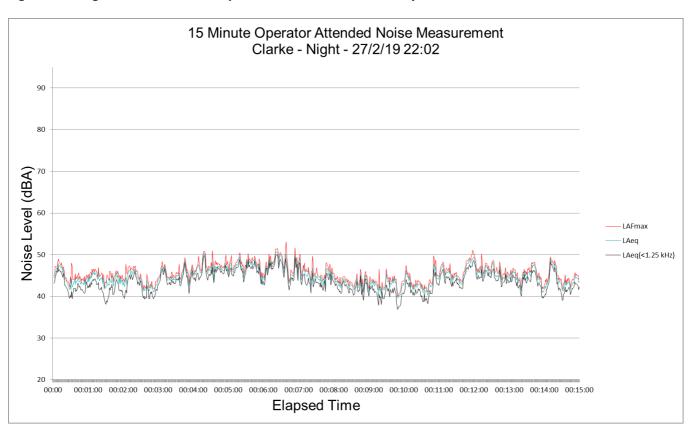


Figure B7 - Day Period - 'Hall' Operator Attended Noise Survey Results

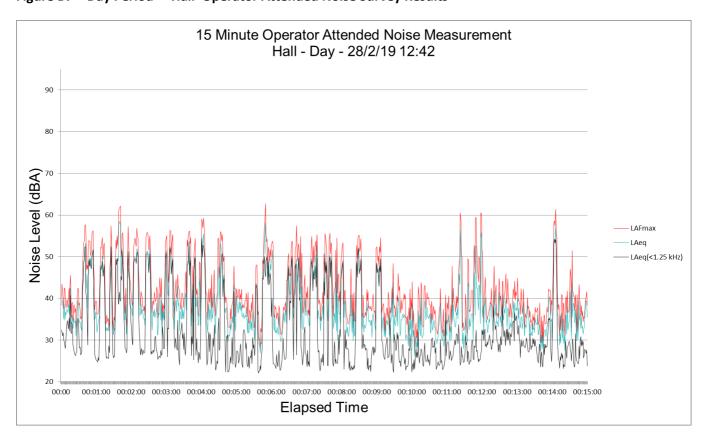


Figure B8 – Evening Period – 'Hall' Operator Attended Noise Survey Results

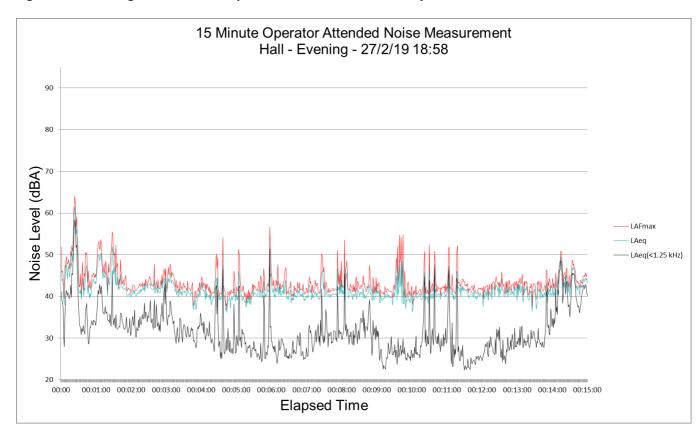


Figure B9 – Night Period – 'Hall' Operator Attended Noise Survey Results

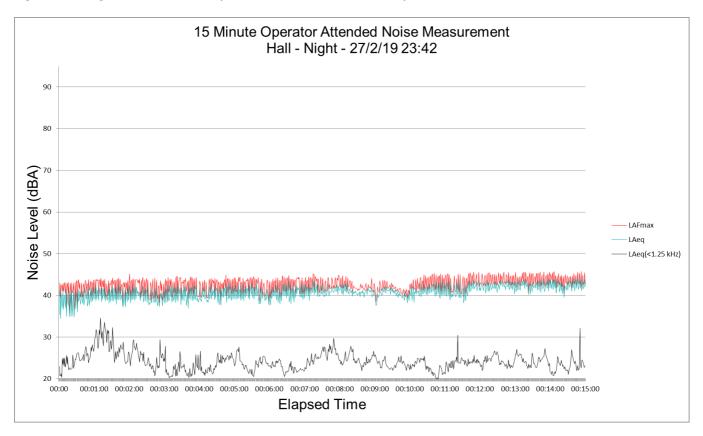


Figure B10 - Day Period - 'Lowrey' Operator Attended Noise Survey Results

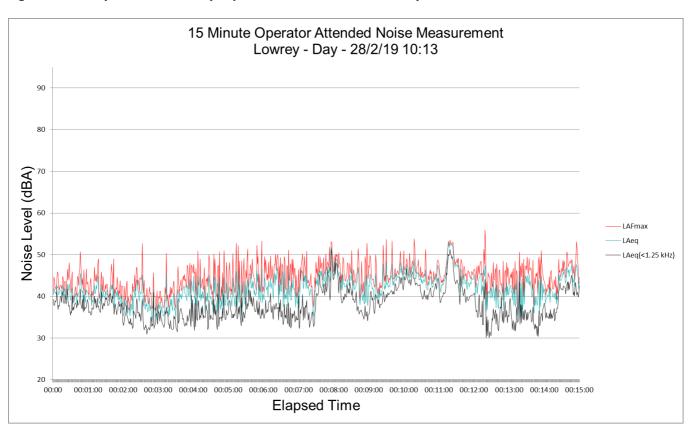


Figure B11 - Evening Period - 'Lowrey' Operator Attended Noise Survey Results

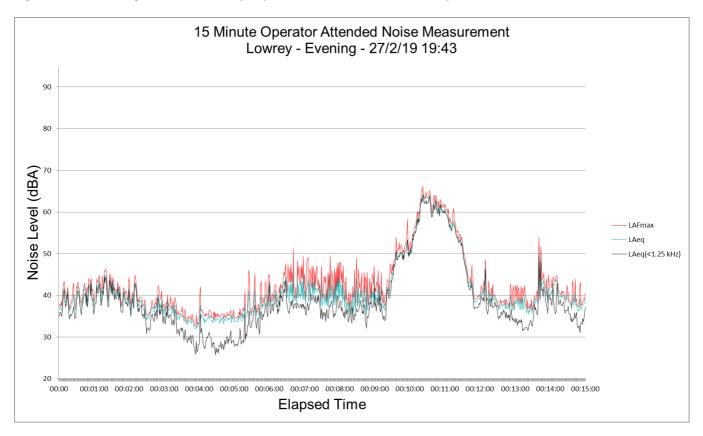


Figure B12 - Night Period - 'Lowrey' Operator Attended Noise Survey Results

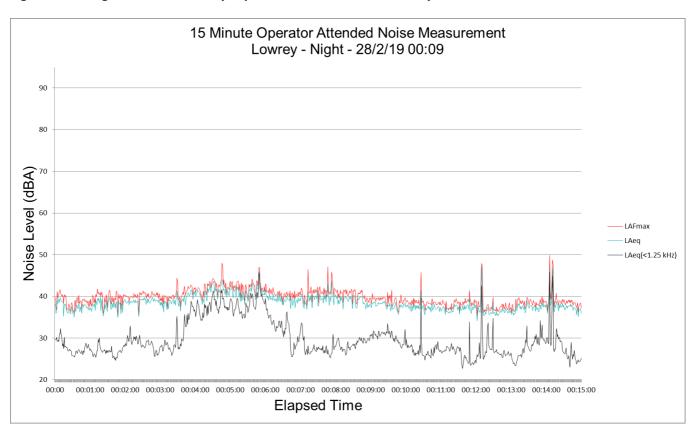


Figure B13 - Day Period - 'Pryce Jones' Operator Attended Noise Survey Results

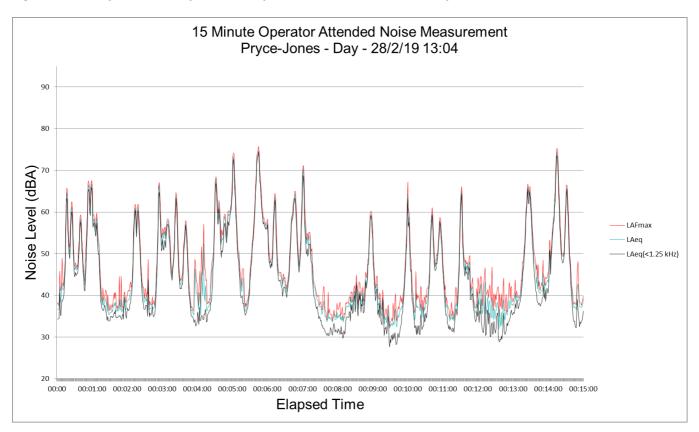


Figure B14 – Evening Period – 'Pryce Jones' Operator Attended Noise Survey Results

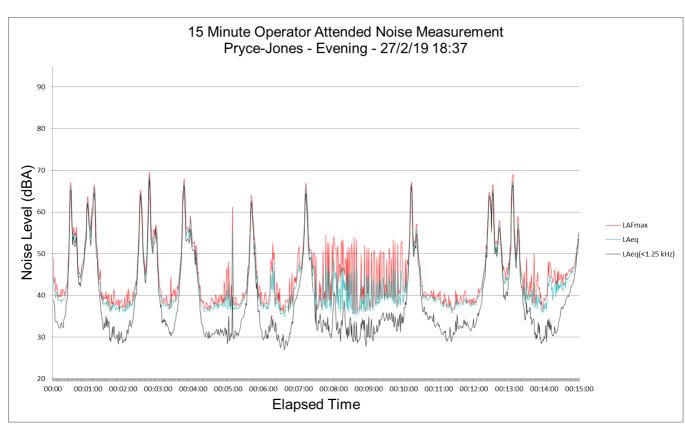


Figure B15 - Night Period - 'Pryce Jones' Operator Attended Noise Survey Results

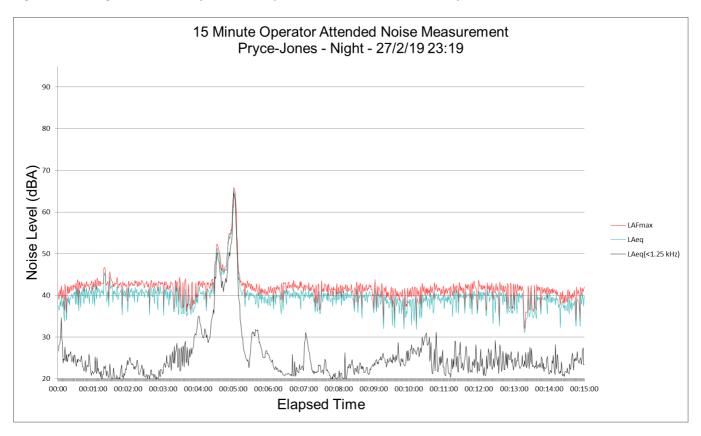


Figure B16 - Day Period - 'Van der Drift' Operator Attended Noise Survey Results

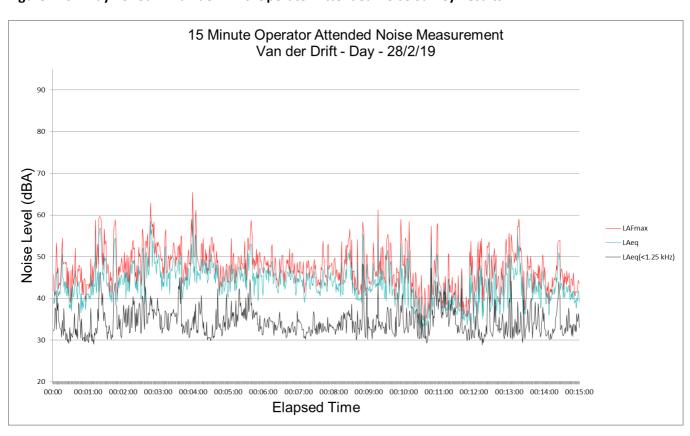


Figure B17 – Evening Period – 'Van der Drift' Operator Attended Noise Survey Results

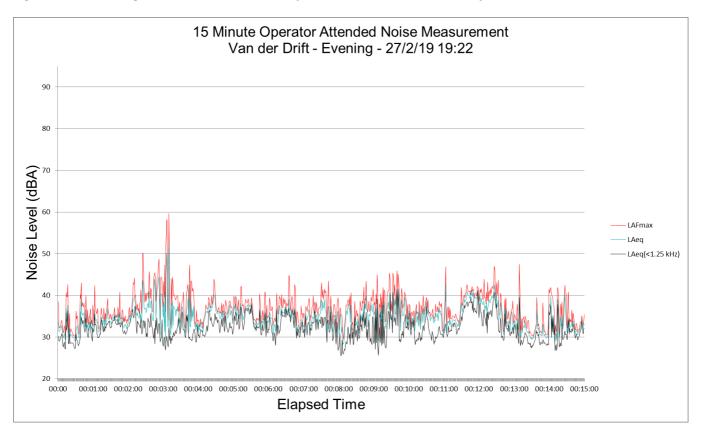
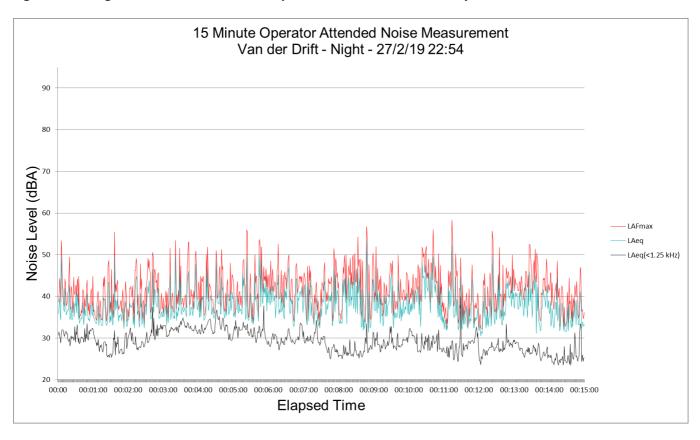


Figure B18 – Night Period – 'Van der Drift' Operator Attended Noise Survey Results



#### **ASIA PACIFIC OFFICES**

#### **BRISBANE**

Level 2, 15 Astor Terrace Spring Hill QLD 4000 Australia

T: +61 7 3858 4800 F: +61 7 3858 4801

#### **MACKAY**

21 River Street Mackay QLD 4740 Australia

T: +61 7 3181 3300

#### **SYDNEY**

2 Lincoln Street Lane Cove NSW 2066 Australia

T: +61 2 9427 8100 F: +61 2 9427 8200

#### **AUCKLAND**

68 Beach Road Auckland 1010 New Zealand

T: +64 27 441 7849

#### **CANBERRA**

Australia

GPO 410 Canberra ACT 2600

T: +61 2 6287 0800 F: +61 2 9427 8200

#### **MELBOURNE**

Suite 2, 2 Domville Avenue Hawthorn VIC 3122 Australia

T: +61 3 9249 9400 F: +61 3 9249 9499

#### **TOWNSVILLE**

Level 1, 514 Sturt Street Townsville QLD 4810

Australia

T: +61 7 4722 8000 F: +61 7 4722 8001

#### **NELSON**

6/A Cambridge Street Richmond, Nelson 7020

New Zealand T: +64 274 898 628

#### **DARWIN**

5 Foelsche Street Darwin NT 0800 Australia

T: +61 8 8998 0100 F: +61 2 9427 8200

#### **NEWCASTLE**

10 Kings Road New Lambton NSW 2305 Australia

T: +61 2 4037 3200 F: +61 2 4037 3201

#### **GOLD COAST**

Ground Floor, 194 Varsity Parade Varsity Lakes QLD 4227

Australia

M: +61 438 763 516

#### **PERTH**

Ground Floor, 503 Murray Street

Perth WA 6000 Australia

T: +61 8 9422 5900 F: +61 8 9422 5901

